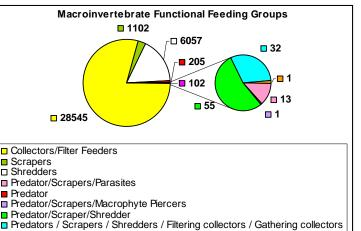
# **Poorarecup Lagoon**

South Coast Wetland Monitoring Project

A healthy wetland should have a representative of each functional feeding group. A loss or dominance in a particular group may indicate a change in ecology of the wetland. The composition of these groups at Poorarecup Lagoon are displayed in the below graph.



Predators/Collectors/Filter Feeders

# Conclusion

Poorarecup Lagoon was previously a fresh, seasonally inundated wetland perched above the water table. Since watertables have risen as a result of clearing for agriculture the wetland receives saline surfacewater and is now connected to saline groundwater which results in highly saline conditions. Total nitrogen levels were high on most occasions however phosphorus was low. Due to the high social and environmental values of Poorarecup Lagoon the main issues to consider is to maintain the integrity and protection of this system.

Some knowledge gaps were identified during the investigation, monitoring and data analysis for this wetland which should be addressed to improve understanding of the water quality and biodiversity and to detect changes over time. The monitoring period was relatively short and some effects of previous and current land use change and management may not yet be evident. Macroinvertebrates would need to be identified to family or species level to allow more detailed analysis of ecological condition and relationship to other wetland characteristics. The hydrology of the wetland and its catchment is not fully understood or monitored, particularly the interaction between groundwater and surface water. A future monitoring program should be developed to address these issues.



June 2008

Melaleuca cuticularis in flooded margins of Poorarecup Lagoon

## **Acknowledgements**

The Department of Water would like to sincerely thank and acknowledge the following people for their assistance and contribution toward the South Coast Wetland Monitoring Program and production of this report.

- Ruhi Ferdowsian (Department of Agriculture and Food, Albany) for providing knowledge of the hydrogeology associated with Poorarecup Lagoon.
- Ania Lorenz, Sherrie Randall, Kevin Hopkinson, and Albany Department of Water team who conducted the monitoring.
- Kevin Hopkinson, Naomi Arrowsmith, Andrew Maughan and others for their support and editing assistance.
- Sherrie Randall and Tracy Calvert for data analysis and report compilation.



Poorarecup Lagoon is popular for picnicing

For further information please contact Tracy Calvert at the Department of Water Albany (08) 9842 5760.



### South Coast Wetland Monitoring Project

This report card summarises the Department of Water's current state of knowledge of the physical, chemical and biological characteristics of Poorarecup Lagoon based on the knowledge gained from investigation and monitoring conducted by the Department of Water through the South Coast Wetland Monitoring Program.

Accompanying this document are appendices that provide more detailed information about the wetland monitoring program, terminology of wetland classification, parameters monitored, methodology and the ANZECC&ARMCANZ guidelines used in this report.

Funding for this program has been provided through the South Coast Natural Resource Management Inc. supported by the Australian Government and the Government of Western Australia.

# About Poorarecup Lagoon



Poorarecup Lagoon is located approximately 46.5km north west of Mount Barker, Western Australia, within the Irwin Inlet Catchment and the sub-catchment of the Kent Rivers. The wetland is at approximately 225m AHD (Australian Height Datum) and the area receives an annual

average rainfall of 555mm.



#### Poorarecup Lagoon



Department of Water Government of Western Australia

7 July 2008 Version One

	GPS Location Coordinates				
Wetland Suite	Easting	Northing	MGA Zone		
Unicup Suite	521589	6191434	50		

Poorarecup Lagoon is located on Crown Reserve within a catchment of approximately 94km<sup>2</sup> which is under the jurisdiction of the Shire of Cranbrook. The Swamp lies within an unfenced wetland vegetation buffer zone that ranges between 38-350m from the wetland edge (including the reserve area).



Riparian vegetation at Poorarecup Lagoon with seagrass wrack deposited on shore

Vegetation includes Eucalyptus occidentalis (Swamp Yate) and *Melaleuca cuticularis* (saltwater paperbark) in the upper and mid storey sparse rushes in the understorey. There are a number of dead trees on the northern edge of the lake and little regeneration





# **Poorarecup Lagoon**

South Coast Wetland Monitoring Project

June 2008

shoreline.

cleared of native vegetation for stock, cropping and picnicking.

physical, chemical and biological parameters as outlined in the appendices.

#### Wetland Classification

observed. Ruppia megacarpa (seagrass) exists levels overflow from the lake was to the south toward within the lake and seagrass wrack deposits on the the Kent River however it is considered there may not have been any overflow for the past 30 years.

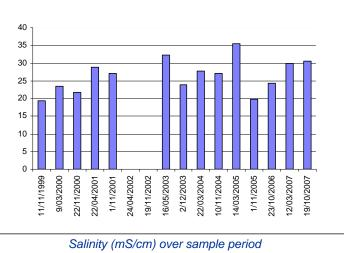
Approximately 50% of the catchment has been Poorarecup Lagoon lies within the geological formation of the Plantagenet group which is made up now plantation forestry. The lake is popular for of marine derived Pallinup Siltstone overlaying the water skiing and an area has been cleared for deeper Werillup formation made up of lignite, clays and coarse sand. The lakes in the area are situated in the tertiary sediments that occur mainly on ancient Comprehensive water quality monitoring drainage channels. Historically Poorarecup Lagoon commenced in November 1999 which includes was a freshwater system perched above the groundwater table and was only seasonally inundated. Since land clearing and groundwater rise, it is highly likely that there is groundwater and wetland connectivity.

Wetland type	Water Salinity	Consistency of Salinity	Size (Metres)	Shape
Lake	Fresh - Hyposaline	Stasohaline	Macroscale 1850 x 1485	Ovoid

Classification of Poorarecup Lagoon has been evaluated on the basis of guidelines developed by V & C Semeniuk Research Group. For further explanation please refer to the appendices.

### Salinity

Salinity over the sample period was highly saline and ranged between 19-35.4 mS/cm. Fluctuations in salinities relate to seasonal fluctuations in rainfall, Nutrients surface runoff, groundwater recharge, discharge to and from the lake and evaporation.



The two watercourses entering the lake drains surface salts especially during the onset of winter when stored salt are initially flushed into the lake. Once flows increase during winter the concentration of salts may decrease. In the past, during high water

The regional groundwater in this area has risen up to 6m since catchment land clearing and is rising at a rate of 20cm per year. Salinities measured from 2000-2008 at a nearby monitoring bore (60410012) ranged between 17.3-22.3mS/cm which correlates with highly saline conditions of the lagoon water. Higher salinities in the lagoon would correspond with high evaporation rates and concentration of salts.

all sample occasions. No TN analysis for some dates 6.0 5.0 4.0 3.0 2.0 1.0 00 /2003 /2004 00 24/04/2002 2 0 /0 4 /2 0 0 6 6 /200 /200( õ 0 ò 9 /1 1 /2 0 0 ر) ر 14/03/2 د 11/200 ° ò 16/05/200 2/12/200 22/03/200 10/11/200 3 /2 0 ( 1 /2 0 ( 1 2 /0 3 /2 0 C 1 9 /1 0 /2 0 C 1 /2 0 ( /2 0 2/04/ 1/11 23/10/ 9 /0 3 22/1 22 NOX-N NH3-N unavailable TN — TN quideline

Total Nitrogen (TN) concentrations ranged between 1.6-5mg/L which exceeded the guidelines developed for ecosystem protection for southwest Australian wetlands for slightly disturbed systems of 1.5mg/L on

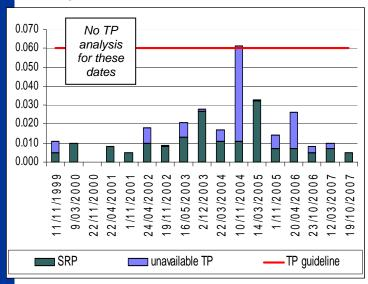
# **Poorarecup Lagoon**

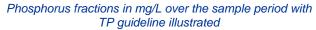
#### South Coast Wetland Monitoring Project

Dissolved inorganic nitrogen fractions of ammonia (NH<sub>3</sub>-N) ranged between 0.01-1.2mg/L which exceeded the recommended guideline value of 0.04mg/L on twelve of the seventeen sample occasions. Total oxidised nitrogen (NOx-N) ranged between 0.01-0.082mg/L which did not exceed the recommended guideline value of 0.1mg/L on any sample occasion.

Total Phosphorus (TP) concentration ranged between 0.005-0.06mg/L which did not exceed the water quality guidelines of 0.06mg/L on any sample occasion.

Soluble Reactive Phosphorus (SRP) (form of phosphorus available for uptake by plants) ranged between 0.008-0.03mg/L which did not exceed the recommended water quality guideline value of 0.03mg/L.





Nutrients may enter Poorarecup Lagoon through inflow from the watercourses to the north and runoff from surrounding agricultural lands that have accumulated nutrient stores over time as well as via groundwater. Low amounts of phosphorus and available phosphorus may indicate nutrients are readily taken up by plants or due to the high phosphorus absorption potential of the clays beneath the agricultural land.

### **Macroinvertebrates**

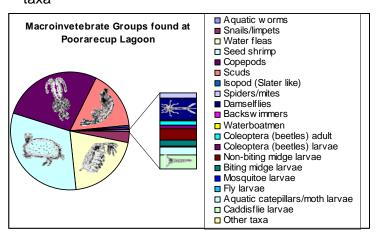
Twenty groups of macroinvertebrates were found at Poorarecup Lagoon during the monitoring period of which the most abundant included; Gastropoda (snails/limpets), Cladocera (water fleas), Ostracoda (seed shrimp), Copepoda

Nitrogen fractions in mg/L over the sample period with TN auideline illustrated



### June 2008

(copepods), Amphipoda (scuds), Notonectidae (backswimmers), Isopoda (slater like), and Other taxa



Other groups of less abundance were found including; Oligochaeta (aquatic worms), Acarina (spiders/mites), Zygoptera (damselflies), Corixidae (waterboatmen), Coleoptera (beetles) adult, Coleoptera (beetles) larvae, Chironomidae (nonbiting midge larvae), Ceratopogonidae (biting midge larvae), Culicidae (mosquitoe larvae), Other Diptera (fly larvae), Lepidoptera (aquatic catepillars/moth larvae), and Trichoptera (caddisflie larvae).

The diversity of macroinvertebrates found over the sample period ranged between four to thirteen groups with a median of eleven which rates as average based on the Ribbons of Blue Wetland Habitat Score.

Each group of Macroinvertebrate play a different role in the food chain, some feed on organic material (Shredders), others feed on fine organic particles (Collectors/filter feeders), others graze on algae (Scrapers), some feed on each other (Predators), others are parasitic (Parasites) and some are Macrophyte piercers that feed off living plants and algae fluids. These groups are called Functional Feeding Groups (FFG). Some Macroinvertebrates fit into more than one of these groups, for example the Water Boatman is a Predator, a Scraper and a Macrophyte piercer.



Macroinvertebrate identification